METHANE HYDRATE ONSITE RESEARCH ACTIVITIES




Figure 1. Pore-scale images of hydrate-bearing sand specimens. Original image (left) is compared to image showing separated fluid phases (right). Orange areas are sand grains; green is hydrate; and blue is water. Sand grains are approximately 200 micrometers in diameter.

NETL

NATIONAL ENERGY TECHNOLOGY LABORATORY

BACKGROUND

Methane hydrate represents a potentially vast natural gas resource for the U.S. and the world. Once thought to be rare in nature, we now know that methane hydrate deposits occur in great abundance in association with arctic permafrost and in sedimentary deposits found along continental shelves. Recent scientific research suggests that the gas hydrate deposits contains more organic carbon than all the world's coal, oil, and gas combined. One key objective of the National Energy Technology Laboratory (NETL) is to develop the knowledge base and facilities to support the environmentally safe development of gas hydrate resources.

In support of this objective, the NETL Methane Hydrate research team is working to obtain high-quality data and information for use in optimizing models of gas hydrate reservoir behavior in a variety of natural settings and under a range of realistic production conditions.

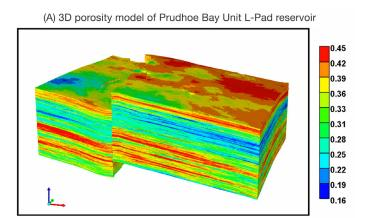




METHANE HYDRATE ONSITE RESEARCH ACTIVITIES

INTRODUCTION

The NETL Methane Hydrate research team combines modeling, code development, and laboratory experimentation to enhance the understanding of methane hydrate properties and behaviors in natural settings and under realistic production scenarios that support the development of the nation's methane hydrate resource potential through focused research activities. These activities include: (1) numerical simulation for predicting methane hydrate reservoir behavior, (2) code development for fully coupled Thermal-Hydrological-Chemical-Mechanical (THCM) models of methane hydrate response and behavior during gas production, (3) laboratory experimentation for fundamental characterization of methane hydrates, and (4) tool development for analysis and characterization of natural methane hydrate samples. Results of these activities will ultimately lead to a better understanding of the role of methane hydrate as an energy resource and as a source and sink for methane in the Earth's global carbon cycle.



(B) Cross-section of L-Pad reservoir model with Well L-106 porosity values superimposed

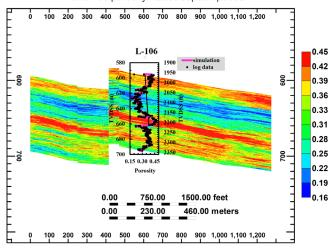


Figure 2. The Prudhoe Bay Unit, L-Pad gas hydrate reservoir North Slope Alaska. (A) 3D model of the L-Pad reservoir geology showing sedimentary layering, faulting, and porosity. (B) Cross-section of the L-Pad reservoir model with Well L-106 porosity curves superimposed—including simulated log curve (in red) and measured log data (black dots).

PROJECT GOAL

The goal of the Methane Hydrate project is to conduct experimental and modeling research on the nature and behavior of natural gas hydrates. This research will improve models for predicting formation, dissociation, and other processes associated with gas hydrates in their natural environment and in realistic production scenarios.

PROJECT OBJECTIVES

Project objectives include: (1) completion of 2D and 3D reservoir modeling runs to estimate gas hydrate reservoir productivity; (2) code development for the open-source THCM simulator; (3) laboratory experimentation on pressurized samples; and (4) tool development for advanced-pressure core testing.

NETL CAPABILITIES NUMERICAL SIMULATION AND CODE DEVELOPMENT

NETL's onsite researchers are leading numerical simulation and code development activities aimed at improving predictive estimates of hydrate reservoir performance. These activities include: (1) numerical estimations of gas production potential and reservoir performance; (2) basin and petroleum system modeling to develop high resolution multi-dimensional basin models of gas hydrate petroleum systems; (3) geomechanical simulation to study mechanisms of reservoir deformation; and (4) code development for a new, open-source THCM simulator that couples gas production and geomechanical modeling and therefore allows for enhanced prediction of hydrate reservoir behavior during production. NETL scientists completed 2D and 3D reservoir modeling efforts for gas production from onshore hydrate reservoirs associated with permafrost on the North Slope of Alaska and from marine hydrate reservoirs of in Gulf of Mexico and offshore India. In addition, work continues for basin modeling and code development for the THCM simulator.

METHANE HYDRATE ONSITE RESEARCH ACTIVITIES

LABORATORY STUDIES

NETL Methane Hydrate laboratory studies are focused on obtaining accurate measurements of hydrological and geomechanical properties of hydrate-bearing sediments. This research will lead to an enhanced understanding of hydrate formation and dissociation processes and the potential development of new techniques for monitoring hydrate behavior during gas production. Laboratory work has focused on completing geomechanical property measurements with single/multi-stage triaxial testing and developing a relative permeability testing apparatus.

TOOL DEVELOPMENT

Methane hydrate tool development activities are aimed at developing a suite of pressure core characterization and testing tools for measuring and observing physical properties of hydrate-bearing specimens at core scale and pore scale. These tools include the Pressure Core Characterization and X-ray Visualization Tool (PCXT), for conducting laboratory tests on pressurized cores at in situ pressure and temperature conditions. These highly specialized tools will support more realistic and relevant property measurements for use as input into hydrate reservoir simulators.

COLLABORATIVE RESEARCH

The NETL Methane Hydrate research team is working to combine NETL's expertise with the broad capabilities of nationally and internationally recognized methane hydrate researchers from universities, industry, and government institutes to realize global energy potential of methane hydrate.




Figure 3. a) contrast enhanced pore space after image segmentation (b) zoomed-in pore space section, darker grey represents hydrate phase and lighter grey corresponds to pore water. Hydrate saturation was determined to be 55%.

PROJECT BENEFITS

Research conducted by the Methane Hydrate research team will lead to a better understanding of hydrate formation and dissociation processes; more effective predictive modeling of hydrate reservoir behavior during a range of different production scenarios; and the establishment of more realistic input parameters for methane hydrate reservoir simulators. Ultimately, these advances will lead to more effective approaches for developing methane hydrate as an energy resource, as well as better strategies for minimizing environmental impacts associated with gas hydrates.

ACCOMPLISHMENTS/ SUCCESSES

The Methane Hydrate research team has accomplished the following:

- 3D heterogeneous reservoir model of methane hydrate formations in the Prudhoe Bay Unit, Kuparuk Site.
- 2D THM simulations for gas production potential from marine hydrate deposits offshore of India.
- Development of new production technology with numerical modeling utilizing CO₂ injection strategy.
- Comprehensive triaxial compression tests performed on gas hydrate bearing sediments with varied hydrate saturations and confining stresses.
- THCM code development with new geomechanical constitutional relation and solid migration formula.
- High resolution 3D visualization of natural sediment containing methane hydrate in the pore space using micro-CT imaging hydrate in pore space with micro-CT scanning.

NETL is a U.S. Department of Energy national laboratory that drives innovation and delivers technological solutions for an environmentally sustainable and prosperous energy future. By leveraging its world-class talent and research facilities, NETL is ensuring affordable, abundant and reliable energy that drives a robust economy and national security, while developing technologies to manage carbon across the full life cycle, enabling environmental sustainability for all Americans.



Research Partners

U.S. Geological Survey | Georgia Institute of Technology | Rensselaer Polytechnic Institute | West Virginia University

Contacts