



NATIONAL ENERGY TECHNOLOGY LABORATORY

BIOGEOCHEMISTRY & WATER TEAM

The GES Biogeochemistry & Water Team (B&W) conducts research on the geochemical, microbiological, and physical effects of energy-related natural resource development and environmental mitigation strategies on natural and engineered geologic systems. By understanding these influences, the team can improve industry processes for resource recovery and environmental monitoring, protection, and mitigation, as well as inform prudent decision-making by operators and regulators.

The B&W Team employs a combination of research strategies in service of its mission:

- Develops new geochemical and biogeochemical testing techniques to conduct experimentation for data collection and subsequent modeling of materials behavior in geologic environments
- Engages in onsite fieldwork and controlled laboratory studies to determine baseline conditions of geologic systems and to assess changes to those conditions
- Employs theoretical and quantitative modeling to analyze coupled processes involving fluid flow, temperature flux, chemical, and biological reactions





GEOLOGICAL & ENVIRONMENTAL SCIENCES www.NETL.DOE.gov

ONSITE RESEARCH

The B&W Team has extensive research experience in geochemical surface science, mineralogy, metagenomics, electrochemistry, isotope analysis, techniques to monitor fluidrock interactions, reactive transport processes, water quality monitoring and mitigation, and characterization of hydratebearing sediments. In the laboratory, the team employs worldclass NETL facilities for fluid chemistry analysis, isotope analysis, microbiological DNA sequencing, subsurface process analysis, geomaterials characterization, cement and wellbore integrity investigations, and studies in high-pressure water environments. Additionally, the team relies on in-house ingenuity to develop new tools and processes to evaluate biological, chemical, and physical processes in geologic environments.




Figure 1. Magnetic survey of a Marcellus Shale well site, showing the proximity of legacy wells to the well pad and horizontal well segments.




Figure 2. NETL researchers utilize synchrotron user facilities for advanced analyses of the chemical properties of geologic samples.

FIELD MONITORING TEAM

The GES Field Monitoring Team identifies, quantifies, and helps mitigate the potential environmental effects or inefficiencies that may arise from the development of subsurface energy resources. This team provides a critical link between NETL's research program (including state-of-the-art facilities and computational research competencies) and the regulators and industry professionals responsible for the safe, efficient development of subsurface energy resources.

The Field Monitoring Team uses a three-pronged approach to realize its goals:

· Works closely with industry contacts to design and implement field experiments that answer key questions about the safety, efficiency, and environmental performance of emerging energy development methods



Figure 3. Airborne and ground-based techniques are used in field studies to locate and test legacy wells for methane emissions.

GEOLOGICAL & ENVIRONMENTAL SCIENCES www.NETL.DOE.gov

ONSITE RESEARCH

- Develops monitoring technologies that provide early warning of unwanted migration of fluid and gas from the subsurface to help identify and potentially mitigate environmental contamination
- Collaborates with industry to assist in the identification of potential environmental and operational vulnerabilities prior to the implementation of energy extraction operations or waste storage/disposal projects

The Field Monitoring Team conducts airborne, ground-based, and subsurface field investigations using NETL's unique mobile laboratory facilities, specialized field instruments, and contracted airborne and subsurface surveys. Team members have extensive expertise in the monitoring and modeling of air quality; quantification of methane emissions; geophysics (seismic, magnetic, electromagnetic, radiometric, and galvanic resistivity); spectral imaging and remote sensing (multispectral, hyperspectral, night-time thermal infrared, and differential absorption Light Detection and Ranging [LiDAR]); tracers (gas, liquid, and proppant tracers); measurement of surface and groundwater quality and flow; and geospatial mapping, analysis, and interpretation.

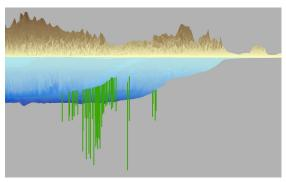
GEOLOGY & GEOSPATIAL ANALYSIS TEAM

The GES Geology & Geospatial Analysis Team (G&GA) provides robust characterization of geologic frameworks that support resource extraction, petroleum production, geothermal development, and carbon storage. These are critical elements to consider when addressing some of the challenges surrounding effective fossil energy resource development and environmental sustainability.

The G&GA Team employs a range of expertise and capabilities to accomplish these goals:

- Uses onsite and mobile laboratories to develop and secure characterization data at a variety of scales (from pore scale to regional scale) and develops subsurface maps and models of earth systems that can inform further research efforts
- · Assesses impacts and risk and reduces the uncertainty of data sets and modeling results through detailed analysis of engineered-natural systems
- Possesses cumulative decades of expertise in the characterization, analysis, and interpretation of geologic systems—including subsurface mapping and model development

The G&GA Team effectively communicates data and predictive outcomes from related modeling activities through a combination of geospatial and geotemporal approaches to data display and state-of-the-art visualization methods. Additionally, the research team manages NETL's Energy Data eXchange (EDX). Developed and advanced by the team, EDX is a unique tool for effectively managing and sharing large quantities of data to enhance collaborative research efforts and data analysis.






Figure 4. A geospatial researcher develops computer models to understand conditions in deep offshore oil and gas wells in the Gulf of Mexico.

GEOPHYSICS TEAM

The GES Geophysics Team seeks to better understand underground fluid flow and deformation of solid materials. With this knowledge, researchers have an enhanced capability to predict the behavior of coupled hydrologic. geomechanical, geophysical, and geothermal processes.

The Geophysics Team applies an array of capabilities to pursue research goals effectively:


• Conducts world-class research to image fluids and rocks under various temperature and pressure conditions at the micro to macro scales

ONSITE RESEARCH

- Develops and demonstrates coupled geomechanical and fluid-flow models for porous and fractured media at the reservoir scale
- Employs computational modeling to analyze data and enhance the team's ability to predict and simulate geophysical behavior

The Geophysics Team has great expertise in the measurement and analysis of rock mechanical properties under simulated in situ conditions; the team is able to measure and simulate rock hydrologic properties on permeable and fractured cores under single and multiphase flow situations with varying stress conditions. Researchers have developed reduced-order models to simulate the behavior of reservoirs, seals, and other subsurface systems. These models include fractured reservoir modeling software (FRACGEN/NFFLOW); two-phase pore scale flow code (NETFLOW); the National Risk Assessment Partnership's Integrated Assessment Model-Carbon Storage (NRAP-IAM-CS), Reservoir Evaluation & Visualization tool (REV), and Reservoir Reduced Order Model Generator (RROM-Gen); and two seal models, the NRAP Seal Reduced-Order Model (NSealR) and the Well Leakage Analysis Tool (WLAT).





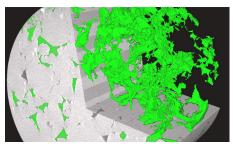


Figure 5. NETL's CT scanners are used to image geomaterials and understand interactions with fluids. Two examples—3D structures of CO_2 reacted zones in cement fractures, and pore space in reservoir rock—illustrate these capabilities.




Figure 6. Reservoir simulation output shows pressures in four layers of a naturally fractured and folded sandstone. Simulation of the injection of carbon dioxide for storage.



Figure 7. Scientist uses multipurpose lab instrument to analyze geomechanical rock properties.

Contacts

Dirk Link

Supervisor, Geochemistry Team Geological & Environmental Systems dirk.link@netl.doe.gov

Brian Dressel

Supervisor, Geo-Analysis & Monitoring Team Geological & Environmental Systems brian.dressel@netl.doe.gov

Mark McKoy

Acting Associate Director
Supervisor, Reservoir Engineering Team
Geological & Environmental Systems
mark.mckoy@netl.doe.gov